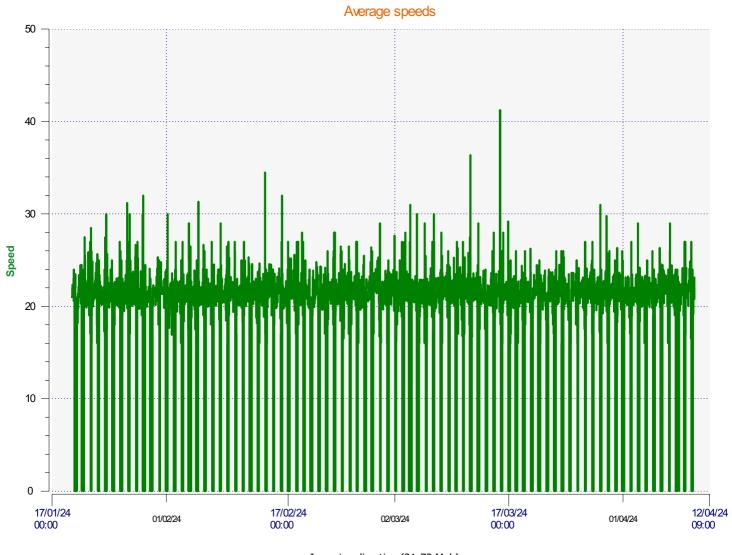


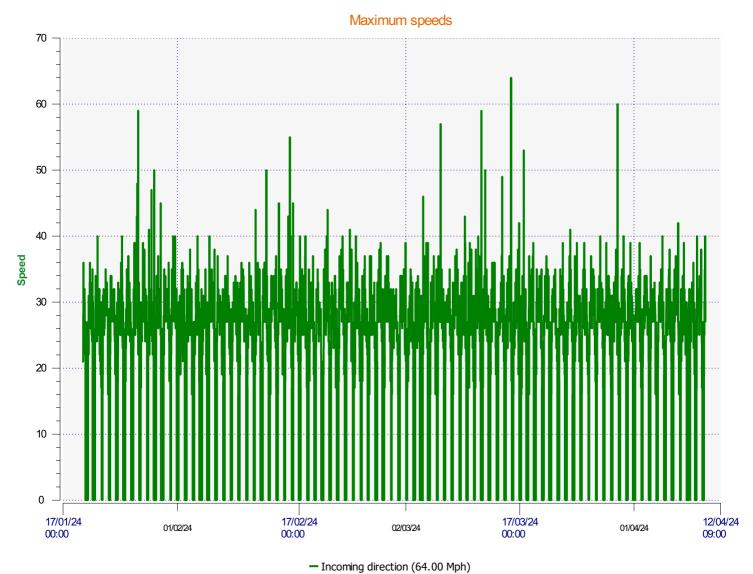
**Location:** 



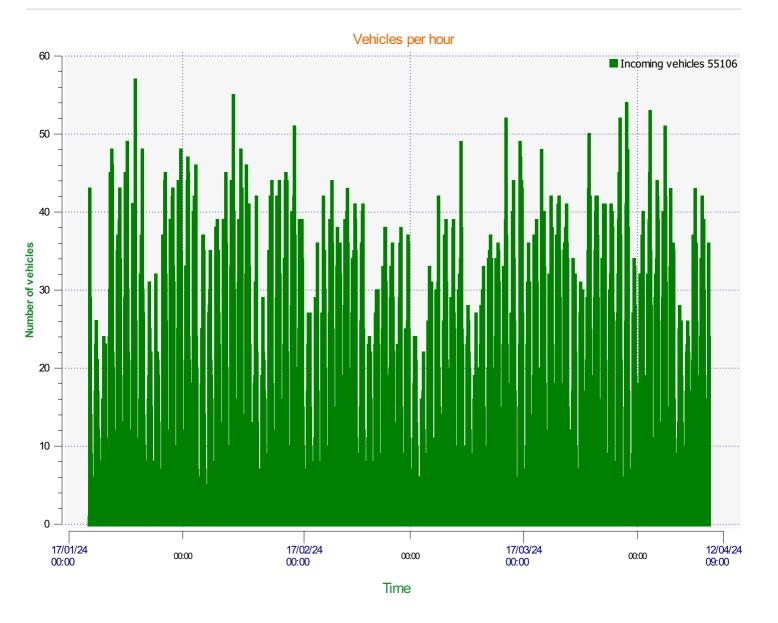
Incoming direction (21.72 Mph)

**Start date:** Friday, January 19, 2024 3:00 PM **End date:** Wednesday, April 10, 2024 9:00 AM

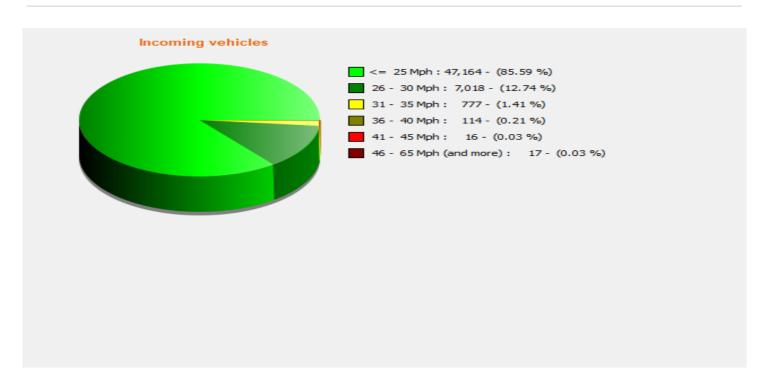
**Location:** 



**Location:** 

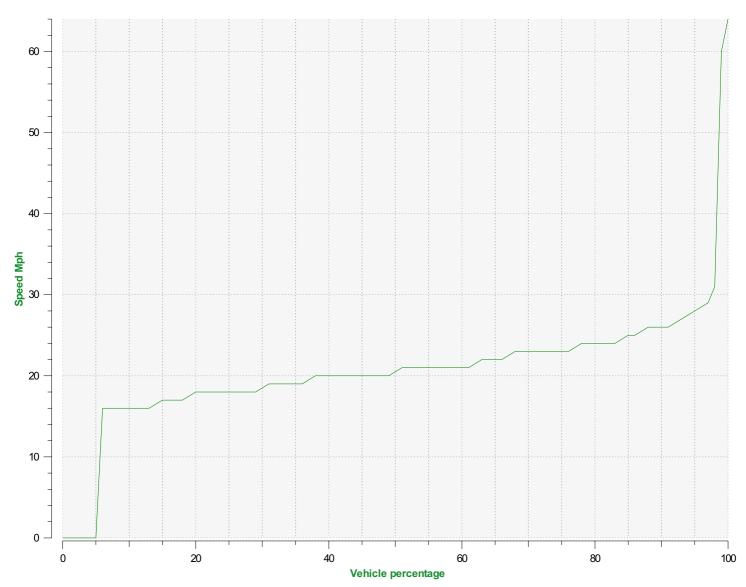


**Location:** 



**Location:** 

Reference: Radar 5.pdf

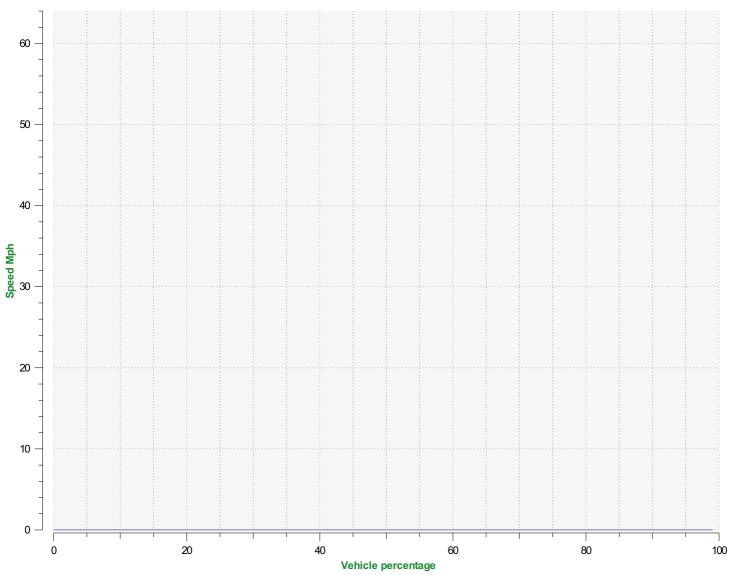


Speed percentiles (incoming)

**V30:** 18.00Mph **V50:** 20.00Mph **V85:** 25.00Mph

Start date: Friday, January 19, 2024 3:00 PM End date: Wednesday, April 10, 2024 9:00 AM

Location:



## Speed percentile(outgoing)

**V30:** 0.00Mph **V50:** 0.00Mph **V85:** 0.00Mph

Start date: Friday, January 19, 2024 3:00 PM End date: Wednesday, April 10, 2024 9:00 AM

Location: